LAND FOR SALE

1.5 ACRE COMMERCIAL SITE WITH I-69 FRONTAGE



W. 7th St., Auburn, IN 46706

- I-69 frontage
- Zoned C2/Limited Commercial
- 32,118 vpd on I-69
- Ideal retail or office site
- Near Walmart and other major retailers

444 E. MAIN STREET, SUITE 203, FORT WAYNE, IN 46802





BRIAN BEANBroker Associate

Broker Associate bbean@zacherco.com 260.422.8474

Industrial, Office, Retail, Land, Brokerage Services, Tenant/Landlord Representation, Site Search and Selection, Valuation and Appraisal, Property Management

PROPERTY INFORMATION

ACREAGE/LOCATION/ZONING

Total Land Area 1.5 Acres
Street Address W. 7th St.
City, State, Zip Auburn, IN 46706
County/Township DeKalb/Keyser
City Limits Inside

Zoning C2/Limited Commercial

POPULATION DEMOGRAPHICS

 1 Mile
 5,455

 3 Miles
 15,060

 5 Miles
 25,069

AVAILABLE UTILITIES

Water/Sewer City of Auburn
Gas NIPSCO
Electricity AEP

PRICE/AVAILABILITY

Sale Price \$199,000 (\$3.05 psf)
Sale Price/Acre \$132,667
Availability Immediately

PROPERTY TAXES

 Parcel Number
 22-05-36-200-047

 Assessment: Land
 \$22,600

 Annual Taxes
 \$664.52 (\$0.01 psf)

 Tax Year
 2017 payable 2018

TRANSPORTATION

Major Road Nearest Site

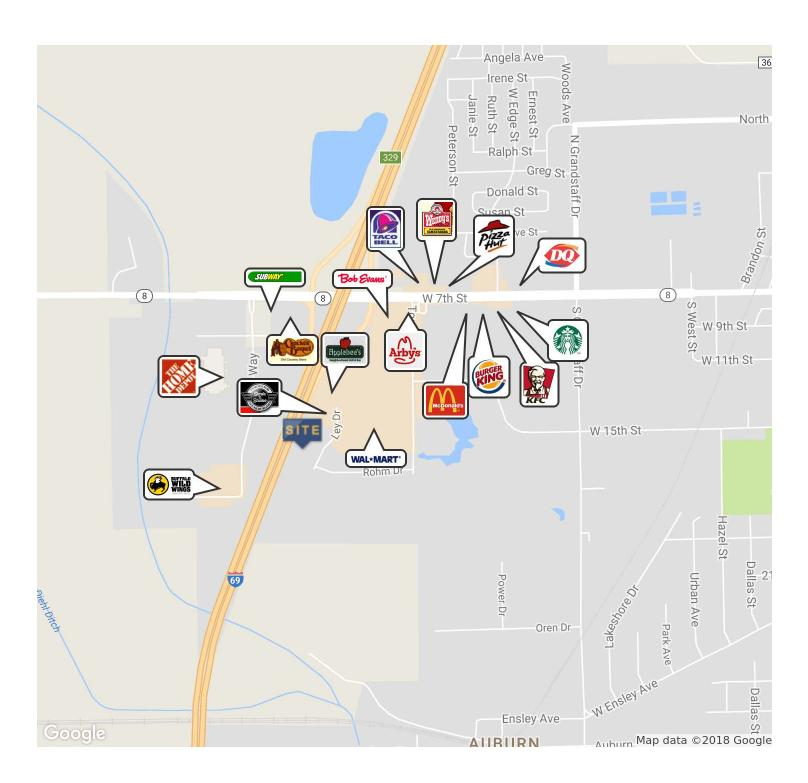
Distance to Interstate 1/2 Mile - I-69
Traffic Counts:

I-69 32,118 vpd
S.R. 8 23,737 vpd



I-69

RETAILER MAP

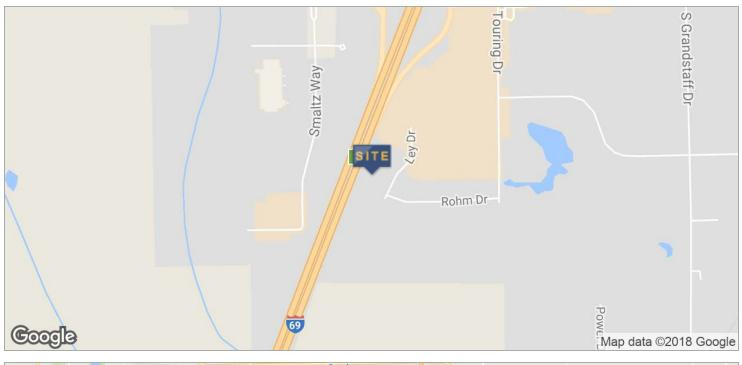






Broker Associate bbean@zacherco.com 260.422.8474

LOCATION MAPS



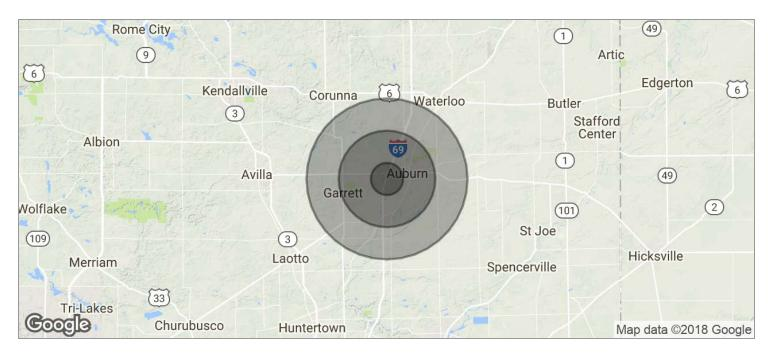




BRIAN BEAN

Broker Associate bbean@zacherco.com 260.422.8474

DEMOGRAPHICS MAP



POPULATION	1 MILE	3 MILES	5 MILES
TOTAL POPULATION	5,455	15,060	25,069
MEDIAN AGE	35.2	35.7	36.6
MEDIAN AGE (MALE)	35.9	36.6	37.2
MEDIAN AGE (FEMALE)	35.2	35.4	36.8
HOUSEHOLDS & INCOME	1 MILE	3 MILES	5 MILES
HOUSEHOLDS & INCOME TOTAL HOUSEHOLDS	1 MILE 2,196	3 MILES 6,082	5 MILES 9,724
TOTAL HOUSEHOLDS	2,196	6,082	9,724



^{*} Demographic data derived from 2010 US Censu.