
BURBANK AIRPORT DISTRICT

RESTAURANT SPACE FOR LEASE



CHRISTINE DESCHAINE

310-887-6440 • cdeschaine@kennedywilson.com CalBRE #00905121

CLARE COLLINS

310-887-3520 • ccollins@kennedywilson.com CalBRE #02023110



2575 N. HOLLYWOOD WAY, BURBANK 91501



PROPERTY DESCRIPTION

Available: Up to: $\pm 2,400 \text{ SF}$

Suite 103: $\pm 1,200$ SF (Month to month)

Suite 104: ±1,200 SF

Rent: \$4.00 PSF/Mo., NNN

Term: 5-10 years

Parking: In common, free and abundant

HIGHLIGHTS

- Surrounded by High-Tech companies and conference hotels
- Minutes from Empire Center, a top producing power center
- 963 Businesses and 1.8M SF of office within one mile
- Adjacent to the Hollywood Burbank Airport; ±4M travelers annually
- Minutes From Interstate 5 and adjacent to Metro/Amtrak train station
- Across the street from the Marriott 395 rooms and 22 meeting rooms

Hollywood Burbank Airport SITE Thornton Ave Valnatin Memoral Bark W.Vanowen St. W.Empire Ave Valnatin Memoral Bark W.Vanowen St. W.Vano

NEIGHBORING TENANTS

















AIRPORT DISTRICT COMPANIES















CHRISTINE DESCHAINE

310-887-6440 • cdeschaine@kennedywilson.com CalBRE #00905121

CLARE COLLINS

310-887-3520 • ccollins@kennedywilson.com CalBRE #02023110

ennedywilson.com



^{*}Prospective tenants are hereby advised that all uses are subject to City approval

2575 N. HOLLYWOOD WAY, BURBANK 91501

Welcome to Burbank's Airport District







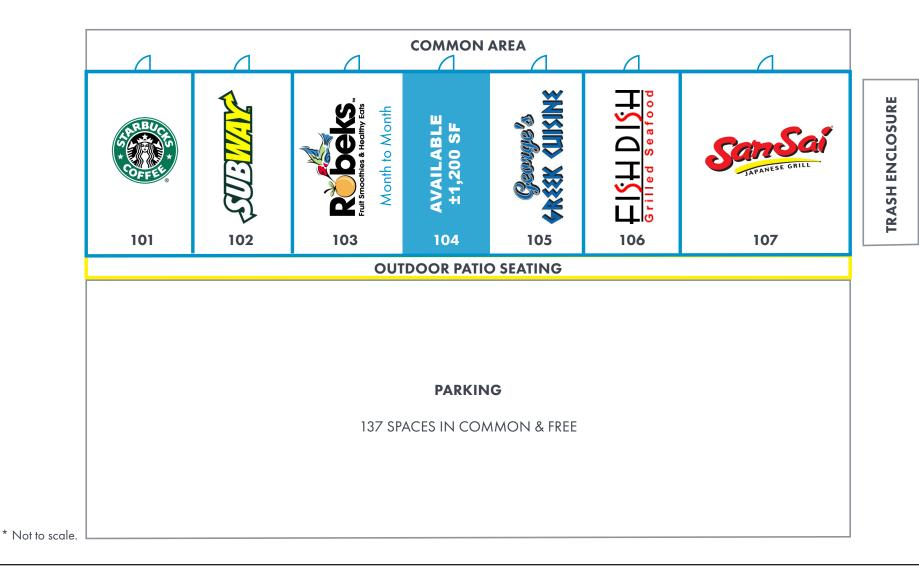




CHRISTINE DESCHAINE
310-887-6440 • cdeschaine@kennedywilson.com
CalBRE #00905121



Site Plan



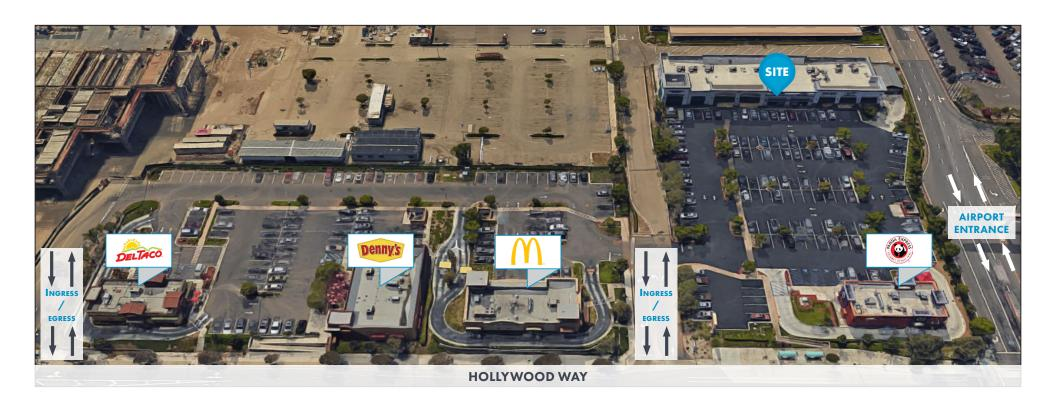
CHRISTINE DESCHAINE

310-887-6440 • cdeschaine@kennedywilson.com CalBRE #00905121



2575 N. HOLLYWOOD WAY, BURBANK 91501

Aerial Overview - Complete Site



CHRISTINE DESCHAINE

310-887-6440 • cdeschaine@kennedywilson.com CalBRE #00905121



2575 N. HOLLYWOOD WAY, BURBANK 91501

Site Images











CHRISTINE DESCHAINE
310-887-6440 • cdeschaine@kennedywilson.com
CalBRE #00905121



2575 N. HOLLYWOOD WAY, BURBANK 91501

Burbank Top 25 Employers



	Employer	Employees	Approx Sq. Ft.
1	Warner Bros.	4,900	>641,000
2	The Walt Disney Company	3,945	1,500,000
3	Providence/St. Joseph Hospital	2,850	616,662
4	Hollywood Burbank Airport	2,200	>18,000,000
5	Burbank Unified School District	1,800	>300,000
6	City of Burbank	1,600	>300,000
7	Deluxe Entertainment	1,500	130,821
8	ABC Inc.	1,170	344,220
9	Entertainment Partners	875	91,194
10	Nickelodeon Animation	700	113,760
11	Senior Aerospace - SSP	590	130,800
12	Foto-Kem Industries, Inc.	565	40,000
13	IKEA US West, Inc.	550	470,000
14	Crane Co, Hydro-Aire Division	545	164,000
15	Capgemini US LLC	482	900
16	Costco Wholesale	450	155,848
17	Cartoon Network	400	<180,000
18	Target Store	379	150,198
19	AAA So.Cal	365	46,764
20	Diagnostic Laboratories	350	27,648
21	Cast & Crew Payroll LLC	304	90,275
22	Midnight Oil Agency, Inc.	282	83,000
23	Macy's	269	261,144
24	Aramark Uniform Services, Inc.	263	86,000
25	Walmart	250	143,137
	Tota	l: 27,327	>23,902,221

CHRISTINE DESCHAINE

310-887-6440 • cdeschaine@kennedywilson.com CalBRE #00905121



2575 N. HOLLYWOOD WAY, BURBANK 91501

Burbank Airport District

Demographics



146,804 10 MINUTE DRIVE-TIME 328,370 15 MINUTE DRIVE-TIME



\$74,620 10 MINUTE DRIVE-TIME \$75,026 15 MINUTE DRIVE-TIME



36.1 10 MINUTE DRIVE-TIME **36.0** 15 MINUTE DRIVE-TIME

MEDIAN AGE

* *

35.3% 10 MINUTE DRIVE-TIME 36.8% 15 MINUTE DRIVE-TIME COLLEGE DEGREE OR HIGHER



53,252 10 MINUTE DRIVE-TIME 120,990 15 MINUTE DRIVE-TIME NUMBER OF HOUSEHOLDS Source: Buxton

Business Profile



81,398 10 MINUTE DRIVE-TIME 191,033 15 MINUTE DRIVE-TIME DAYTIME WORKFORCE



963 WITHIN ONE MILE RADIUS
12,783 WITHIN THREE MILE RADIUS
NUMBER OF BUSINESSES

Source: The Nielsen Company, Buxton

The Airport District generated 30% of Burbank's total sales tax revenue from 849 businesses within the district.

*Source: HdL Sales Tax Data, Third Quarter, 2016

CHRISTINE DESCHAINE
310-887-6440 • cdeschaine@kennedywilson.com
CalBRE #00905121

