Planned Retail Shopping Center



PRIMARY TRADE AREA: ESTIMATED AT 70,778± POPULATION



HIGHLIGHTS

- Adjacent to O'Reilly Auto Parts
- New residential growth area

- ♦ Estimated Traffic Volume: 52,237± projected cars per day
- ♦ Excellent access/visibility from Freeway 99

For Additional Information Please Contact:

Troy McKenney

Senior Vice President - Investment Division 559.447.6277 - tmckenney@pearsonrealty.com CA BRE #00952671

SWC of Clinton and Marks Avenues - Fresno, California

Newmark Grubb Pearson Commercial

FRESNO OFFICE: 7480 N Palm Ave Suite 101 Fresno CA 93711, T 559.432.6200 VISALIA OFFICE: 3447 S Demaree St Visalia CA 93277, T 559.732.7300

www.ngpearson.com

EMOGRAPHI ETAILS ш \triangle 2 \triangle

AVAILABLE FOR LEASE

SWC of Clinton and Marks Avenues - Fresno, CA



DESCRIPTION:

This planned shopping center development will be located at the southwest corner of Clinton and Marks Avenues in Fresno, California and the site encompasses 9± acres including the adjacent O'Reil Iy Auto Parts. The location offers excellent exposure and direct, convenient access to U.S. Freeway 99 and Freeway 180 interchange. The proposed development will attract a customer base, servicing the daily needs of the population east and west of Freeway 99. The estimated trade area has a population of approximately 70,778±, which supports the need for "additional retail development."

Prominent, well-established developers and builders have taken a serious interest in West Fresno, resulting in additional housing as well as new schools including a collegiate stadium and K-12 education complex district.

TOTAL LAND SIZE: 9± acres

PARKING: 5± stalls per 1,000 sq. ft.

ZONING: CG/UGM (Commercial General)

LEASE RATE: Negotiable

DEMOGRAPHICS:

See Map for Primary Trade Area Boundaries on back page	1 MILE	1.5 MILES	2 MILES	PRIMARY TRADE AREA	COUNTY OF FRESNO
Population Estimated 2015	19,014	41,570	66,777	70,778	971,217
Population Projection 2020	19,323	42,479	68,501	73,245	1,014,566
Estimated Growth 2015-2020	1.62%	2.19%	2.58%	3.49%	4.46%
Average HH Income 2015	\$37,424	\$41,626	\$43,259	\$46,905	\$60,382
Source: Claritas 2015				See page 4	

TRAFFIC FLOW:

Clinton Avenue is one of the few streets in Fresno where traffic can cross Freeway 99. The intersection of Clinton and Marks is the first intersection west of Freeway 99 on Clinton Avenue, making the amount of traffic passing through this intersection on a daily basis substantial.

HIGHWAY 99 IMPROVEMENTS

Due to the California High-Speed Rail Project, the off-ramps and overpass at Clinton Avenue are being modified and widened and other existing off-ramps in the area are being closed.

TRAFFIC COUNTS:

There are 52,237± projected cars per day traveling through the intersection of Marks and Clinton Avenue. Source: City of Fresno Department of Traffic Engineering (*A 3% increase multiplier has been applied per year to calculate ADT for 2015) (SEE ENCLOSED TRAFFIC FLOW INFORMATION)

Approximately 105,000± projected cars per day travel on Freeway 99 at the Clinton Avenue exit. Source: Cal Trans (*A 3% increase multiplier has been applied per year to calculate ADT for 2015)



FRESNO OFFICE: 7480 N Palm Ave Suite 101 Fresno CA 93711, T 559.432.6200 VISALIA OFFICE: 3447 S Demaree St Visalia CA 93277, T 559.732.7300

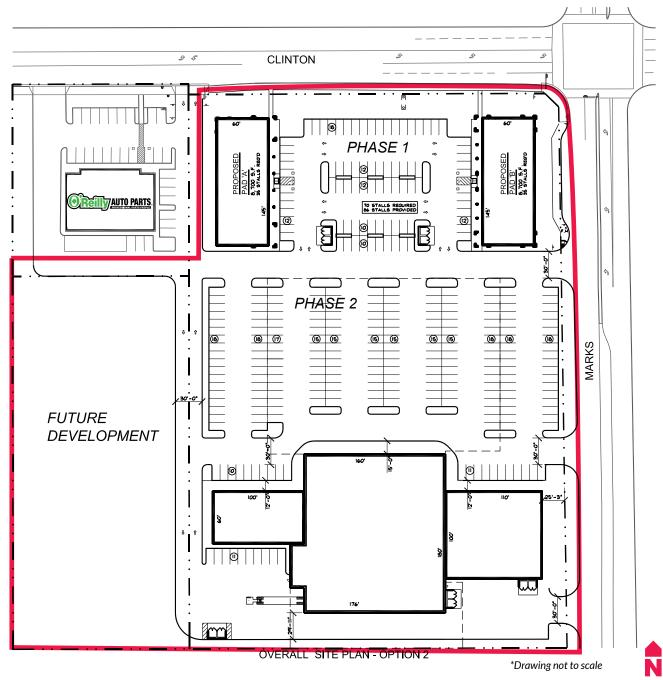
www.ngpearson.com

 \triangle

AVAILABLE FOR LEASE

Planned Retail Shopping Center





*Proposed Site Plan Subject to Change



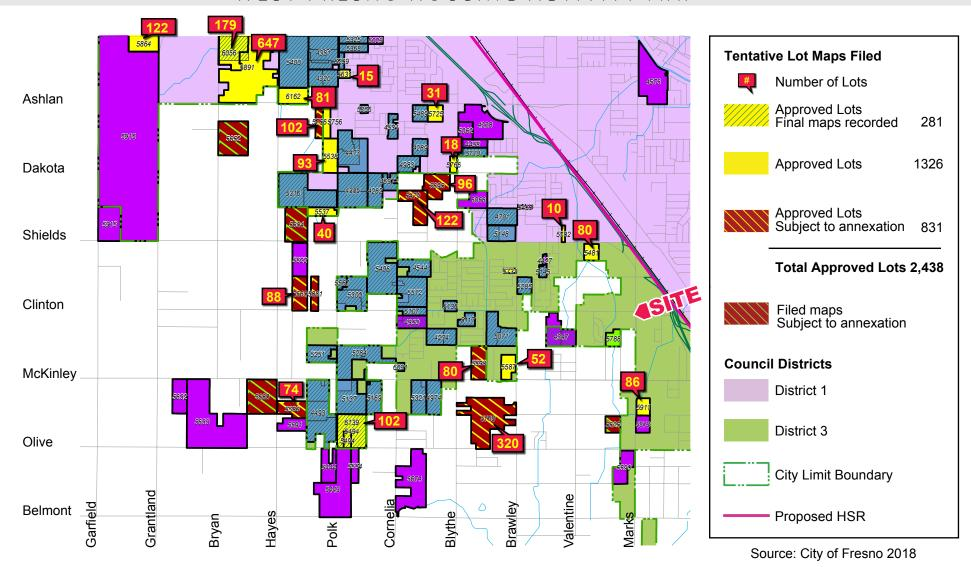
FRESNO OFFICE: 7480 N Palm Ave Suite 101 Fresno CA 93711, T 559.432.6200 VISALIA OFFICE: 3447 S Demaree St Visalia CA 93277, T 559.732.7300

www.ngpearson.com

SWC of Clinton and Marks Avenues - Fresno, CA



WEST FRESNO HOUSING ACTIVITY MAP



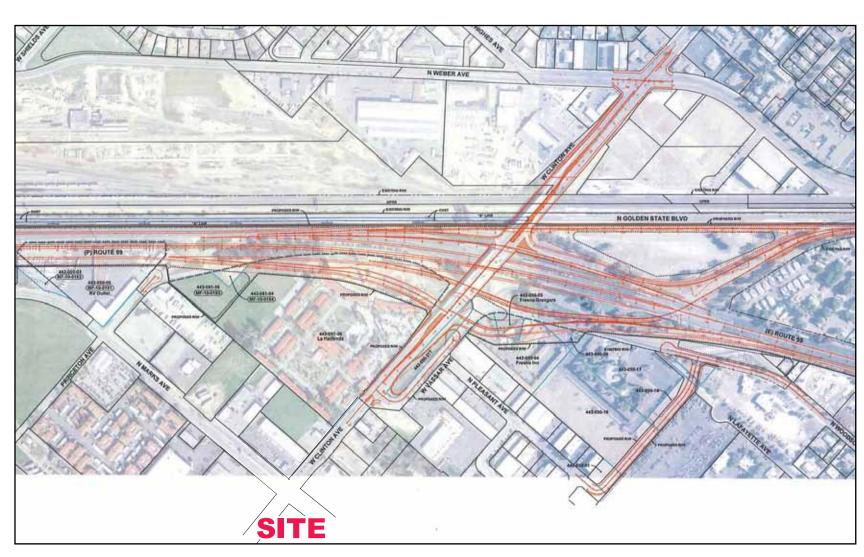
Newmark Grubb Pearson Commercial

FRESNO OFFICE: 7480 N Palm Ave Suite 101 Fresno CA 93711, T 559.432.6200 VISALIA OFFICE: 3447 S Demaree St Visalia CA 93277, T 559.732.7300

www.ngpearson.com

SWC of Clinton and Marks Avenues - Fresno, CA







Newmark Grubb Pearson Commercial

FRESNO OFFICE: 7480 N Palm Ave Suite 101 Fresno CA 93711, T 559.432.6200 VISALIA OFFICE: 3447 S Demaree St Visalia CA 93277, T 559.732.7300

SWC of Clinton and Marks Avenues - Fresno, CA

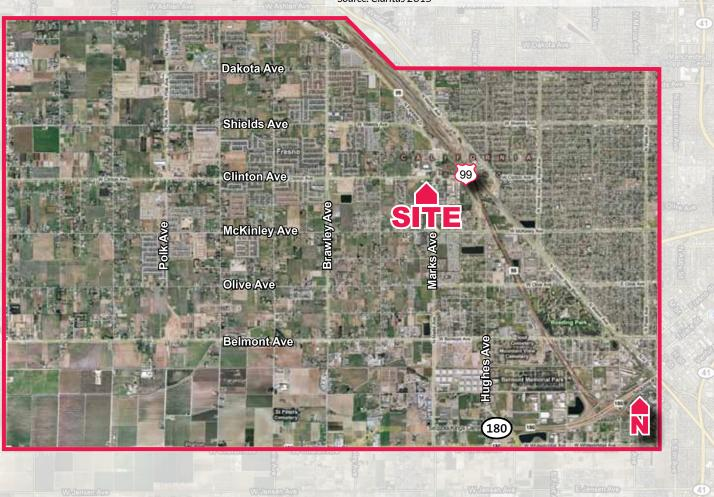


DEMOGRAPHICS:

PRIMARY TRADE AREA

Population Estimated 2015 70,778
Population Projection 2020 73,245
Estimated Growth 2015-2020 3.49%
Average HH Income 2015 \$46,905

Source: Claritas 2015



EXCLUSIVELY OFFERED BY:

Troy McKenney

Senior Vice President - Investment Division 559.447.6277 - tmckenney@pearsonrealty.com CA BRE #00952671

Newmark Grubb

Pearson Commercial

AREA MAP

Ш

TRAI

PRIMARY

FRESNO OFFICE: 7480 N Palm Ave Suite 101 Fresno CA 93711, T 559.432.6200 VISALIA OFFICE: 3447 S Demaree St Visalia CA 93277, T 559.732.7300

www.ngpearson.com